SAFETY IMPROVEMENT PROJECT

E15TH & Foothill Crash Response



City of Oakland Department of Transportation

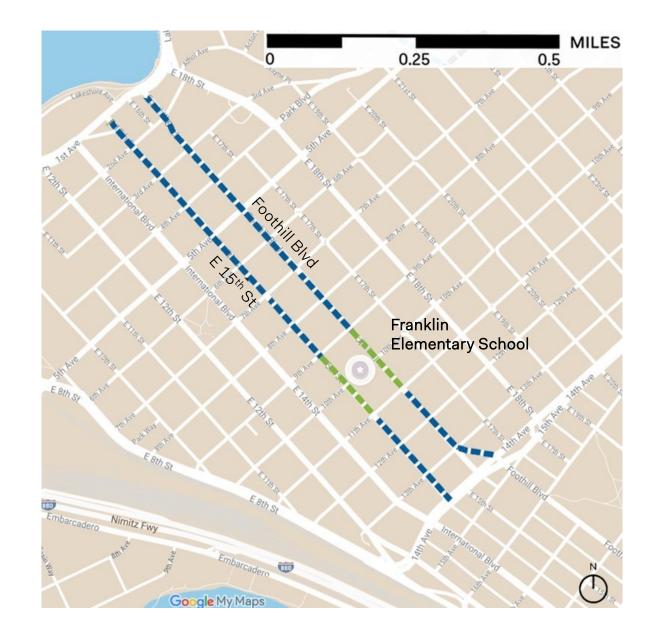


Today's Goals

- Overview of the City's plans to improve E 15th and Foothill Blvd project
- 2. Project Timeline
- 3. Questions/comments

Project Extent & Goals

- Crash Response
 - 4th Grader hit and severely injured by a drunk driver in October 217
- Improve traffic safety, especially for children and seniors
- Calm traffic to encourage more people to walk, bike and take transit



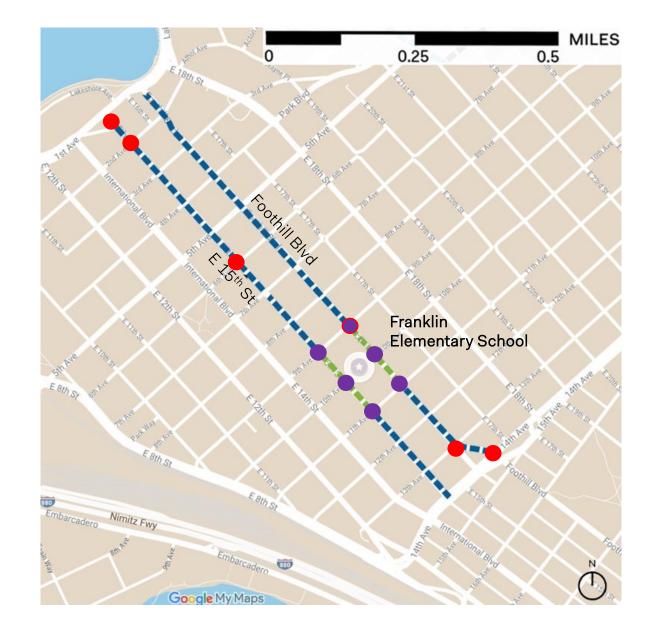
Intersection Pedestrian Improvements

School Zone

- 9th & E 15th
- 10th & E 15th
- 11th & E 15th
- 9th & Foothill
- 10th & Foothill
- 11th & Foothill

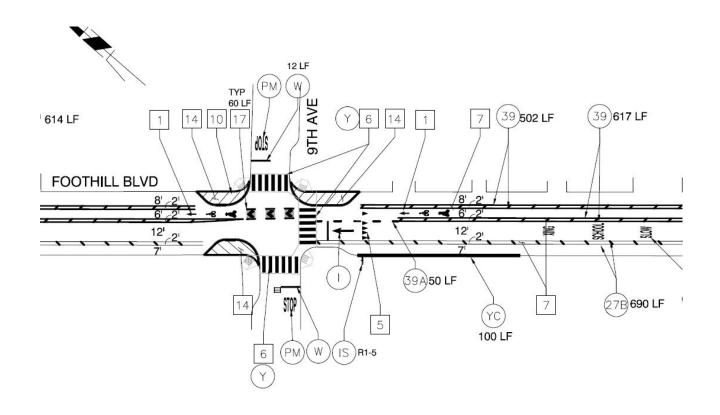
High Injury Network Intersections

- 1st & E 15th
- 2nd & E15th
- 6th & E 15th
- 13th & Foothill
- 14th & Foothill



Improvements

- Road Diet
- Repaving
- Traditional buffered bike lanes from 1st Ave to 14th Ave
 - Both E 15th St and Foothill Blvd
- Painted safety zones
 - Vertical elements and rubber wheels stops at HIN intersections
- High visibility crosswalks
- Consolidated bus stops



Timeline

- 2017
 - Crash Response October
- 2018
 - Initial Outreach
 - Bella vista NCPC
 - Greater San Antonio NCPC
 - Preferred Design Development
 - Left side buffer bike lane
 - Parking protected bike lanes around Franklin Elementary
 - No repaving
- 2019 (original construction year)
 - Identified for repaying
 - Bicycle and Pedestrian Advisory Commission (BPAC)
 - Expressed concerns with bicyclist having to maneuver from right side lanes to left side lanes at large intersections.
 - Concerns with loading zone and protected bike lanes in front of school
 - Re-evaluation of Street Design
- 2020
 - Shift to 2nd option Street design
 - Construction late 2020 early 2021



*Note bike lane will be on right side of bus

Any questions or comments?

Thank you!

Speed Bump Application

Manuel Corona, OakDOT mcorona@Oaklandca.gov